The Science of Where

Chris Nickola

EXIT R A MA

- 17

THE SCIENCE OF WHERE

A Framework and Process

Geographic Knowledge

Measuring



Web GIS Is the Modern GIS Architecture

Helping Everyone Do Their Work Better

Distributed . and Interconnected

 \bigcirc



ArcGIS Simplifies Working With All Types of Data

Using Web Services and Maps, Scenes, and Layers



ArcGIS Brings the Power of Location to Everyone Extending the Reach of GIS



ArcGIS Government Solutions Industry Focused Apps and Capabilities

Local & State Government



Open Source, Supported and No Cost

Simplifying and Accelerating Deployment

Emergency Management

Monitor Performance

Tackle Opioid Epidemic

Reduce Homelessness

Assess Resiliency

Flections Public Health Free Service Public Houlth Free Service Manage Mode Road Nations							
Enry Voting: Reduce Homelessness Nationane Daployment Reports? Develop Pre-Indicet Plans Promote Plant (Parking) Manage Monunity Versite Respond to Enrogendes Stabilize Versite Plant (Willing) Stabilize Versite Plant (Willing) Promote Villic Parking Manage Monunity Versite Plant (Willing) Stabilize Versite Plant (Willing) Stabilize Versite Plant (Willing) Promote Villic Parking) Manage Monunity Versite Plant (Willing) Stabilize Versite Plant (Willing) Stabilize Versite Plant (Willing) Promote Villic Plant (Parking) Manage Monunity Versite Plant (Willing) Promote Villic Plant (Parking) Manage Monunity Versite Plant (Willing) Promote Villic Plant (Parking) Manage Monunity Versite Plant (Parking) (Parking) Manage Monunity Versi	Elections	Public Health	Fire Service	Public	Works	Planning and	Development
Exection Policy Place Planting Plantin Planting Planting<	Share Election Results	Tackle Opioid Epidemic	Improve Fire Operations	Maintain Public Road Network	Inventory ROW Assets	Manage Address Information	Encourage Orderly Growth
Poling Variations Drug Activity Reporter Intersace Fire Prevention Respond to Energencies Status reporter Manage ROW Activities Prevention Respond to Energencies Status report of Calculator Prevention Respond to Energencies Status report of Calculator Prevention Respond to Energencies Status report of Calculator Prevention Respond to Energencies Prevention Respond to Energencis Prevention Respond to Energencies <th>Early Voting</th> <th>Reduce Homelessness</th> <th>Develop Pre-Incident Plans</th> <th>Promote Public Parking</th> <th>Manage Mosquito Populations</th> <th>Promote Vibrant Communities</th> <th>Stabilize Neighborhoods</th>	Early Voting	Reduce Homelessness	Develop Pre-Incident Plans	Promote Public Parking	Manage Mosquito Populations	Promote Vibrant Communities	Stabilize Neighborhoods
Election Results Orig Drop of Locator Respond to Emergencies Frage the babic Street Tree Investion Main Respond to Emergencies Bringet Instrume Miss Drop of Calculator Drop Orop of Calculator ADD Incomo Basimize Capital Presenters Basimize Ca			Increase Fire Prevention	Reduce Traffic Fatalities	Signal Inventory Manage ROW Activities	Manage Community Events	
Backbon Redults Drug Drug-File AdD Locator Respond to Appeal Bidge Inventory Address Crowdsource) Neght Outstinuts Land Records Drug Drug-File Color AdD Incention/ Maximize Capital Investments Bidge Inventory Address Crowdsource) Bidge Inventory Address Crowdsource) Neght Outstinuts/File Neght Outstinuts/File<			Respond to Emergencies	Road Wallitenance Agreements		Community Addresses	
Manual betwin Mage for print databalis Add base of the print databalis Add base of the print databalis Method base of the print databal	Election Results	Drug Drop-off Locator	Respond to Emergencies			visualize Proposed Developments	Property Condition Survey
Implementation Maximize Capital Investments Payement Marking Investments Maximize Capital Investments Payement Marking Investments Maximize Capital Investments Land Records Opicid Trautement Locator Target Hazard Analysis Carab Analysis Guard Tail Investments Promote Vibrant Communities Demolition Tracker Manage Assessment Roll Opicid Response Dabband Pre-Incident Plan Coordinator High Injury Network Locator Street Functioner Street Functioner Capital Projectioner Projectioner Capital Projectioner Capital Projectioner Projectioner <t< td=""><td>Historical Election Results Gallery</td><td>Ŭ I</td><td>AED Locator</td><td>Respond to Emergencies</td><td>e i</td><td>Address Crowdsourcing</td><td>Neighborhood Early Warning</td></t<>	Historical Election Results Gallery	Ŭ I	AED Locator	Respond to Emergencies	e i	Address Crowdsourcing	Neighborhood Early Warning
Land Records Usedap versions Reduce frame values Gaudral inventory Promote Vbrant Communities Promote Vbrant Communities Manage Assessment Roll Opioid Response Dashboard Pre-Incident Plan Coordinator High Injury Network Locator Stree Furniture Inventory Intendities Point in Time Counts Pre-Incident Plan Rold Inventory Field and scious Crish Dashboard	My Elected Representative	Health Resource Inventory	AED Inventory	Maximize Capital Investments			Blight Status
Pain Manage Assessment Roll Oplid Response Dashboard Target Hazard Analysis Crash Analysis Cualitation Methods Mortgage Consulting Code Violation Mortgage Consulting Code Violation Determine Property Value Respond to Appeals Pre-Incident Plan Field Internation Vision Zaro Rainod Crossing Inventory Mortgage Consulting Locator Engage Public Code Violation Normales Service Locator Pre-Incident Plan Indie Inventory Engage the Public Street Furthurse Inventory Mortgage Community Functs Pain Mortgage Community Functs Pre-Incident Plan Indie Inventory Mortgage Community Functs Pre-Incident Plan Indie Note Pre-Incident Plan Indie Note Street Intersection Inventory Mortgage Community Functs Pain Mortgage Community Functs Pain Mortgage Community Functs Functs Calendar Public Community Functs Functs Calendar Public Notification Determine Property Value Organize Foundational Date Emergencice Sastance Respond to Emergencice Mortgage Community Functs Public Notification Data Mortgage Conductory Pre-Incident Plan Field Indingrow Mortgage Condicitation Respond to Emergencice	Land Records	Opioid Treatment Locator	Develop Pre-Incident Plans	Reduce Traffic Fatalities			Demolition Tracker
Image deferments Oppose tesponse basing or replanded mean basing of might injery vetwork bodder Sate Fundation mean by and the mean b	Land Records	Pain Management Locator	Target Hazard Analysis	Crash Analysis	Guardrail Inventory		Mortgage Counseling Locator
Determine Property Value Reduce Non-lessness Pre-Incident Plan Dashboard Vision Zero Maintodu Cossing Inventory May Neighborhood Services Construction Activity Tracker Respond to Appeals Homeless Point in Time Counts Pre-Incident Plan Dashboard Fatal and Serious Crash Dashboard Traffic Calming Inventory Manage Community Events Construction Activity Tracker Inform Public Homeless Activity Reporter Increase Fire Prevention Citizen Problem Reporter Cycling Infrastructure Inventory Events Calendar Public Comment Determine Property Value Organize Foundational Data Emergency Assistance Respond to Emergencies Mosquito Field Disarding Mosquito Head Neurol Events Coordination Entrie Organization Value Analysis Dashboard Perform Crime Analysis Emergency Assistance Respond to Emergencies Mosquito Field Disarding Mosquito Field Disarding Events Coordination Entrie Organization Value Analysis Dashboard Perform Crime Analysis Warming/Cooling Center Locator Filod Planing Mosquito Field Disarding Events Coordination Entrie Organization Property Tax Assessment Appeals Inform the Public Warming/Cooling Center Reporter	Manage Assessment Roll	Opioid Response Dashboard	Pre-Incident Plan Coordinator	High Injury Network Locator	Street Furniture Inventory		Code Violation
Respond to Appeals Homeless foundational inter Counter Pre-Indent Hain absorbed of Pre-Indent Hain absorbed for Homeless Activity Reporter Pre-Indent Hain absorbed Pre-Indent Hain absorbed Fre-Indent Hain absorbed Engage the Public Hain Caming Interliny Engage the Public Manage Community Events Construction Activity Fracter Inform Public Homeless Activity Reporter Increase Fre Prevention Citize Problem Reporter Street Intersection Inventory Cycling Infrastructure Inventory Events Calendar Public Comment Community Parcels Law Enforcement File Safety Survey May Tash Services Mosquito Aduticide Planning Events Permit Public Comment Value Analysis Dathboard Perform Crime Analysis Emergency Assistance Respond to Emergencies Mosquito Field Observations Events Coordination Perform Crime Analysis Value Analysis Dathboard Perform Crime Analysis Warming/Cooling Center Locator Flood Planning Mosquito Feld Observations Events Coordination Performance Management Value Analysis Dathboard Inform the Public Nortice Intersection Inventory Mosquito Service Report Mosquito Service Report Mosquito Service Report Nosquito Service Report Performance Management Performance Management Visualize Properties Inform the Public Nortice Inform Crime Analysis Capital Project Cloatorals Mosquito Service Report Mo	Determine Property Value	Reduce Homelessness	Pre-Incident Plan Field Inventory	Vision Zero	Railroad Crossing Inventory	Incentive Zones	Engage Public
Inform Public Homeless Service Locator Pre-Incident Plan Locator Engage the Public Street Intersection Inventory Manage Community Seriets Park Locator Tax Map Book Law Enforcement Fire Safety Survey My Tash Services Manage Mosquito Adulticide Plantion Events Permit Public Comment Octemmine Property Value Organize Foundational Data Respond to Emergencies Mosquito Field Observations Events Sermit Review Photo Survey Value Analysis Dashboard Perform Crime Analysis Emergency Assistance Respond to Emergencies Mosquito Field Observations Events Sermit Review Photo Survey Value Analysis Dashboard Perform Crime Analysis Emergency Assistance Mosquito Field Observations Events Sermit Review Performance Management Property Tax Assessment Appeal Inform the Public Masage Community Pareits Mosquito Spray Areas 3D Public Survey Performance Management My Tax Distribution Taxtical Operation Planner Capital Project Darmatis Mosquito Spray Areas 3D Public Survey Performance Management My Tax Distribution Tattical Operation Planner Capital Project Darmatis Capital Project Revie	Respond to Anneals	Homeless Point-in-Time Counts	Pre-Incident Plan Dashboard	Fatal and Serious Crash Dashboard	Traffic Calming Inventory	My Neighborhood Services	Construction Activity Tracker
Homeless Activity Reporter Increase Fire Prevention Citizen Problem Reporter Cycling Infrastructure Inventory Levents Centre Calculations Tax Map Book Law Enforcement Fire Safety Survey My Trash Services Manage Mosquito Adulticide Planning Events Permit Review Public Notification Determine Property Value Organize Foundational Data Emergency Assistance Respond to Emergencies Mosquito Heal Uborers Events Site Map Entriee Organization Value Analysis Dashboard Perform Crime Analysis Warning/Cooling Center Locator File O Planning Mosquito Larvicide Reporting Events Map Gailery Performance Management Respond to Appeals Inform the Public Near Repeat Analysis Near Repeat Analysis Capital Project Dashboard Mosquito Service Request Mosquito Service Request Usualize Proposed Developments Performance Management My Tax Distribution Tactical Operation Planner Capital Project Dashboard Mosquito Service Request Mosquito Syray Areas 3D Public Survey My Tax Distribution Tactical Operation Planner Capital Project Dashboard Row Permit Review Visualize Proposed Developments Performance Management My Tax Distribution Tactical Operation Planner Capital Project Dashboard Mosquito Syray Areas 3D Public Survey My Tax Distribution	PUDIIC LAHU SULVEV EUITINE	Homeless Service Locator	Pre-Incident Plan Locator	Engage the Public	Street Intersection Inventory	Manage Community Events	Park Locator
Tax Map Book Fire Safety Survey My Trash Services Manage Mosquito Populations Events Permit Public Notification Determine Property Value Organize Foundational Data Emergency Assistance Respond to Emergencies Mosquito Adulticide Planning Events Site Map Public Notification Value Analysis Dashbard Perform Crime Analysis Marming/Cooling Center Locator Flood Planning Mosquito Health Concerns Events Site Map Performance Management Respond to Appeals Develop Tactical Plans Warming/Cooling Center Reporter Flood Planning Mosquito Service Request Nosquito Populations Visualize Proposed Developments Performance Management Property Tax Assessment Appeal Inform the Public Near Repeat Analysis Capital Inprovement Plan Mosquito Spray Areas 3D Public Survey Performance Management My Tax Distribution Tactical Operation Planner Capital Project Locator Mosquito Spray Areas 3D Public Survey Performance Management My Tax Distribution Tactical Operation Planner Capital Project Locator Mosquito Spray Areas 3D Public Survey Performance Management My Tax Distribution Tactical Operation Planner Capital Project Locator Row Permit Manager <td>Inform Public</td> <td>Homeless Activity Reporter</td> <td>Increase Fire Prevention</td> <td>Citizen Problem Reporter</td> <td>Cycling Infrastructure Inventory</td> <td>Events Calendar</td> <td>Public Comment</td>	Inform Public	Homeless Activity Reporter	Increase Fire Prevention	Citizen Problem Reporter	Cycling Infrastructure Inventory	Events Calendar	Public Comment
Community Parcels Law Enforcement Respond to Emergencies Adopta Mosquito Adulticide Planning Events Permit Review Photo Survey Determine Property Value Organize Foundational Data Emergency Assistance Respond to Emergencies Mosquito Field Observations Events Ste Map Entre Organization Value Analysis Dashboard Perform Crime Analysis Mosquito Coling Center Locator Flood Planning Mosquito Population Surveillance Events Map Gallery Performance Management Develop Tactical Plans Inform the Public Mosquito Coling Center Reporter Capital Improvement Plan Mosquito Service Request Sorve/CP Mosquito Service Request Sorve/CP Performance Management Inform the Public Near Repeat Analysis Events Permit Review Capital Project Dashboard Mosquito Service Request Sorve/CP Mosquito Service Request Sorve/CP Performance Management My Tax Parcel Viewer Develop Tactical Plans Capital Project Locator Mosquito Service Request Sorve/CP Mosquito Service Request Sorve/CP Visualize Proposed Developments Nosquito Service Request <td< td=""><td>Tax Map Book</td><td></td><td>Fire Safety Survey</td><td>My Trash Services</td><td>Manage Mosquito Populations</td><td>Events Permit</td><td>Public Notification</td></td<>	Tax Map Book		Fire Safety Survey	My Trash Services	Manage Mosquito Populations	Events Permit	Public Notification
Determine Property Value Organize Foundational Data Emergency Assistance Respond to Emergencies Mosquito Field Observations Events Site Map Value Analysis Dashboard Perform Crime Analysis Warning/Cooling Center Locator Flood Planning Mosquito Larvicide Reporting Events Site Map Events Map Gallery Performance Management Respond to Appeals Inform the Public Mosquito Copital Investments Mosquito Service Request Iocal Government 3D Scenes Performance Management Inform the Public Near Repeat Analysis Events Operation Surveillance Mosquito Service Request Iocal Government 3D Scenes Buelog Tactical Plans Performance Management My Tax Distribution Tactical Operation Planner Capital Project Locator Mosquito Service Request Iocal Government 3D Scenes Buelog Tactical Plans Visualize Proposed Developments Performance Management My Tax Distribution Tactical Operation Planner Capital Project Locator Mosquito Service Request Nosquito Se	Community Parcels	Law Enforcement			Mosquito Adulticide Planning	Events Permit Review	
Value Analysis Dashboard Perform Crime Analysis Warming/Cooling Center Locator Flood Planning Mosquito Larvicide Reporting Events Coordination Entire Organization Respond to Appeals Develop Tactical Plans Marming/Cooling Center Locator SnowCOP Mosquito Larvicide Reporting Events Map Gallery Performance Management Property Tax Assessment Appeal Inform the Public Maximize Capital Improvement Plan Mosquito Service Request Local Government 3D Scenes 3D Public Survey Maximize Capital Project Journals Develop Tactical Plans Capital Project Journals Manage ROW Activities Subalize Proposed Developments Performance Management My Tax Distribution Develop Tactical Planser Capital Project Journals Mosquito Spray Areas 3D Public Survey Sublic Survey Sublic Survey Sublic Survey Nosquito Spray Exclusions Nosquito Spray Exclusions Visualize Proposed Developments Nosquito Surveillance Nosquito Spray Exclusions Nosquito Surveillance Sublic Survey Nosquito Surveillance Nosquito Su	Determine Property Value	Organize Foundational Data			Mosquito Field Observations	Events Site Map	Those survey
Tax Reverted Properties Perform Chine Analysis Warming/Cooling Center Reporter Those Fundance Mosquito Larvicide Reporting Events Map Gallery Performance Management Respond to Appeals Long Long Maximize Capital Investments Mosquito Larvicide Reporting Visualize Proposed Developments Performance Management Property Tax Assessment Appeal Near Repeat Analysis Capital Inprovement Plan Mosquito Spray Areas 3D Public Survey Performance Management Tax Parcel Viewer Develop Tactical Plans Capital Project Dashoard Mosquito Spray Areas 3D Public Survey Performance Management My Tax Distribution Tactical Operation Planner Capital Project Locator Mosquito Spray Areas 3D Public Survey Performance Management School Locator Tactical Operation Planner Capital Project Locator Row Permit Manager Visualize Proposed Developments Visualize Proposed Developments Visualize Proposed Developments Visualize Proposed Developments School Locator Tactical Operation Planner Capital Project Locator Row Permit Manager Calculate Solar Radiation Visualize Proposed Developments Visualize Proposed Developments Visualize Proposed Developments Visualize Proposed Developments Visualize	Value Analysis Dashboard				Mosquito Health Concerns	Events Coordination	Entire Organization
Develop Tactical Plans Warming/Cooling Center Reporter Maximize Capital Investments Mosquito Population Surveillance Visualize Proposed Developments Performance Management Property Tax Assessment Appeal Inform the Public Near Repeat Analysis Capital Inprovement Plan Mosquito Spray Areas 3D Public Survey Performance Management Tax Parcel Viewer Develop Tactical Plans Capital Project Dashboard Mosquito Spray Areas 3D Public Survey Performance Management My Tax Distribution Tactical Operation Planner Capital Project Journals Manage ROW Activities Visualize Proposed Developments Performance Management School Locator Tactical Operation Planner Capital Project Journals Manage ROW Activities Visualize Proposed Developments Performance Management Residential Comp Finder Tactical Operation Dashboard Capital Project Journals Manage ROW Permit Manager Calculate Solar Radiation Performance Management Residential Comp Finder Tactical Operation Surveillance Capital Project Popost ROW Permit Manager Calculate Solar Radiation Performance Management Residential Comp Finder Tactical Operation Surveillance Capital Project Plans ROW Permit Manager Calculate Solar Radiation		Perform Crime Analysis	Warming/Cooling Center Locator		Mosquito Larvicide Reporting	Events Map Gallery	Performance Management
Property Tax Assessment Appeal Inform the Public Mosquito Capital Improvement Plan Mosquito Service Request Local Government 3D Scenes Inform the Public Near Repeat Analysis Capital Project Dashboard Mosquito Spray Areas 3D Public Survey Tax Parcel Viewer Develop Tactical Plans Capital Project Journals Manage ROW Activities Visualize Proposed Developments My Tax Distribution Tactical Operation Planner Capital Project Plans ROW Permit School Locator ROW Permit Manager Calculate Solar Radiation Residential Comp Finder Inform the Public Capital Project Review ROW Permit Review School Locator ROW Permit Review Under Compation Surveillance Inform the Public Capital Project Review ROW Permit Review School Locator Dublic Come Man Local Covernment 3D Scenes School Locator Row Permit Manager Visibility Assessment Develop Tactical Operation Dashboard Capital Project Review ROW Permit Dashboard School Locator School Loc		Develop Tactical Plans	Warming/Cooling Center Reporter		Mosquito Population Surveillance	Visualize Proposed Developments	
Inform the PublicNear Repeat AnalysisCapital Project DashboardMosquito Spray Areas3D Public SurveyTax Parcel ViewerDevelop Tactical PlansCapital Project DournalsMosquito Spray ExclusionsVisualize Proposed DevelopmentsMy Tax DistributionTactical Operation PlannerCapital Project LocatorROW PermitVisualize Proposed DevelopmentsSchool LocatorTactical Operation DashboardCapital Project PlansROW Permit ManagerCalculate Solar RadiationResidential Comp FinderInform the PublicCapital Project ReviewROW Permit ReviewShadow Impact Analysis		Inform the Public	Set of the Indian March 1995		Mosquito Service Request	Local Government 3D Scenes	Performance Management
Neal Repeat Analysis Clapital Project Dasiboard Mosquito Spray Exclusions Tax Parcel Viewer Develop Tactical Plans Capital Project Dournals My Tax Distribution Tactical Operation Planner Capital Project Dournals School Locator Tactical Operation Dashboard Capital Project Plans Residential Comp Finder Tactical Operation Surveillance Capital Project Reports Inform the Public Capital Project Review ROW Permit Dashboard Develop Tactical Operation Dashboard Capital Project Review ROW Permit Dashboard Residential Comp Finder Inform the Public Capital Project Review ROW Permit Review					Mosquito Spray Areas		
My Tax Distribution Tactical Operation Planner Capital Project Dotator Manage ROW Activities Visualize Proposed Developments School Locator Tactical Operation Dashboard Capital Project Plans ROW Permit Visibility Assessment Residential Comp Finder Tactical Operation Surveillance Capital Project Reports ROW Permit Dashboard Calculate Solar Radiation Number Comp Keyling Comp Keyli					Mosquito Spray Exclusions	SS Fublic Survey	
School Locator Tactical Operation Dashboard Capital Project Deats ROW Permit Visibility Assessment School Locator Tactical Operation Dashboard Capital Project Plans ROW Permit Manager Calculate Solar Radiation Residential Comp Finder Tactical Operation Surveillance Capital Project Reports ROW Permit Dashboard Shadow Impact Analysis					Manage ROW Activities	Visualize Proposed Developments	
School Docator Tactical Operation Dashboard Capital Project Plans ROW Permit Manager Calculate Solar Radiation Residential Comp Finder Tactical Operation Surveillance Capital Project Reports ROW Permit Dashboard Shadow Impact Analysis Inform the Public Dublic Ginon Man Statual Project Review ROW Permit Review Shadow Impact Analysis				Capital Project Locator	ROW Permit	Visibility Assessment	
Residential Comp Finder Tactical Operation Surveillance Capital Project Reports ROW Permit Dashboard Shadow Impact Analysis Inform the Public Dublic Circo Man Status Description Shadow Impact Analysis				Capital Project Plans	ROW Permit Manager		
Inform the Public Capital Project Review ROW Permit Review	Residential Comp Finder	Tactical Operation Surveillance		Capital Project Reports	ROW Permit Dashboard		
Dublic Crimo Man		Inform the Public		Capital Project Review	ROW Permit Review	- Shadow Impact Analysis -	
Public Crime Map External Agency Projects ROW Permit Locator		Public Crime Map		External Agency Projects	ROW Permit Locator		
Neighborhood Crime Reports Pavement Moratoriums ROW Permit Public Comment		Neighborhood Crime Reports		Pavement Moratoriums	ROW Permit Public Comment		
Participatory Budgeting				Participatory Budgeting			

State Government

Transportation	Public Health	Agriculture	Natural Resources	Fish and Wildlife	Economic Development	Secretary of State
Reduce Traffic Fatalities	Analyze Birth Outcomes	Monitor & Report Invasive Pests	Engage Citizen Scientists	Engage the Public	Attract Businesses	Share Election Results
Inventory ROW Assets	Conduct Restaurant Inspections	Protect Water Quality	Monitor Permit Status	Wildlife Photo Survey	Manage Community Events	Early Voting
Manage Snow Operations	Birth Outcome Briefing	Invasive Pest Status	Analyze Environmental Impact	Wildlife Management	Incentive Zones	Election Polling Places
	My Health Services	Invasive Pest Surveys	IVIONITOR PERMIT STATUS	Area Locator	Property Lister	Election Results
Inform Public	Conduct Restaurant Inspections	Invasive Pest Viewer	Monitor Water Quality	Hunting License Locator	Property Listing Reviewer	Historical Election Results Gallery
	Restaurant Inspections	Protect Water Quality	Engage the Public	Park and Recreation Locator	Manage Community Events	My Elected Representative
	Restaurant Inspection Results	BMP Dashboard	Analyze Environmental Impact	State Trail Locator	Events Calendar	
		BMP Reports	Environmental Analysis		Events Permit	Entire Organization
	Law Enforcement	BMP Surveys	Environmental Impact Briefing		Events Permit Review	Organize Foundational Data
	Organize Foundational Data		Environmental Impact		Events Site Map	Community Addresses
Manage Snow Operations	Perform Crime Analysis		Public Comment		Events Coordination	Community Parcels
SnowCOP	and an address of the second		Environmental Screening	[] (] 분위님 [C] [() [Events Map Gallery	Public Land Survey Editing
Inform the Public	Develop Tactical Plans		Monitor Water Quality			Carlos Angel Constant and State
Transportation 511	Inform the Public		Water Quality Inspections			
Road Closures	Near Repeat Analysis		Water Quality Status			
	Develop Tactical Plans		Engage the Public			
	Tactical Operation Planner		Water Access Locator			
	Tactical Operation Dashboard		Rest Martine 2015 Billion (1999) Barrier			
	Tactical Operation Surveillance					
	Inform the Public					
	Public Crime Map					

Neighborhood Crime Report

Resilience						
Preparedness	Response	Recovery	Mitigation	Resilience		
Organize Foundational Data	Maintain Situational Awareness	Conduct Damage Assessments	Assess Vulnerabilities	Become More Resilient		
Prepare for Incidents Community Addresses	Assess Incident Impact	Collect Health & Safety Reports	Hazard Assessment & Analysis Hazard Vulnerability Assessment	Community Resilience Community Resilience Surveys		
Engage the Public	Inform the Public	Manage Storm Damage	Community Mitigation	Community Impact		
Manage Community Events	Produce Emergency Maps	Citizen Reports	Mitigation Feedback	Resilience Dashboard		
Prepare for Incidents	Incident Status Dashboard	Public Safety Reports		Resilience Outreach		
Flood Planning	Incident Briefing Road Closures	Health & Safety Reports Health & Safety Dashboard		Community Impact Dashboard		
Engage the Public	Assess Incident Impact	Manage Storm Debris				
Emergency Assistance	CAMEO Tools	Debris Reporting				
Floodplain Inquiry	Inform the Public					
My Hazard Information	Impact Summary Map					
Manage Community Events	Shelter Locator					
Events Calendar	Evacuation Zones					
Events Permit	Public Information					
Events Permit Review	Produce Emergency Maps					
Events Site Map	Emergency Management Maps					
Events Coordination						
Events Map Gallery						



Environmental Screening State of Nebraska State of Idaho Country of South Africa Florida Fish and Wildlife Adirondack Park Organization



Transportation 511

Council of Canterbury - NZ

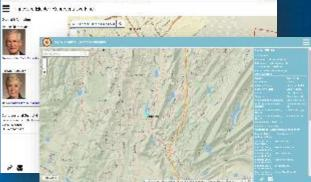
State of Illinois State of Indiana State of Iowa

State of Kentucky

Florida DEM

State of Maryland Washington, DC

> Elected Officials Alabama Tennessee

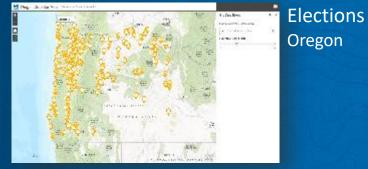




constant Photo Survey
 constant of the second seco

Photo Survey State of Louisiana

Implementations





Community Aggregation Wisconsin, New Mexico, Kansas, Michigan ...

Orchestrate Field Operations with No-Code

Use the ArcGIS Apps to plan, optimize and coordinate your mobile workforce



Deploy complete field mobility solutions

Deploy Modern Low-Code Apps

Minimize customization and expense while maximizing impact

Web App Templates



Image: state stat

Web AppBuilder

AppStudio



Native Apps

Leverage the ArcGIS APIs and SDKs

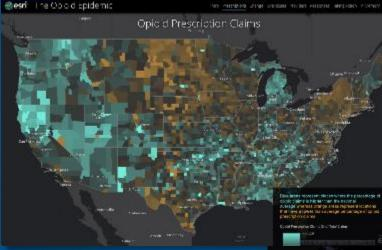
When you need fine grained control over your apps and integrations



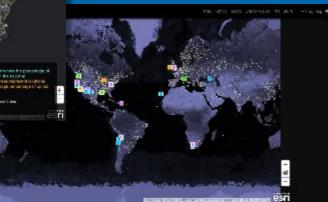
developers.arcgis.com

Use Maps to Tell Compelling Stories

Aligned with your mission objectives and initiatives



storymaps.arcgis.com





A Gallery of DCNR Story Maps

Story Maps serve as virtual visits to the wide variety of Pennsylvania natural wonders, recreational amenities, and conservation focused points of interest. By combining intelligent web maps that incorporate text, photos, and interactive map-related function story maps will take you to places you may never get to see, or inspire you to visit in the near future. Take a journey around Pennsylvania with the story maps listed below.

Ⅲ =



Exploring Pennsylvania's Top Ten Trail Gaps

The intent of the top ten trail gaps is to establish the top priority trail projects for Pennsylvania and to raise public awareness of the need for funding and interagency. cooperation to complete these gaps. These were selected as the top ten trail gaps out of 38 nominations submitted by trail partners throughout the commonwealth. Mew Map>



25 Must-See Pennsylvania State Parks

Pennsyhania actually has 121 must-see state parks, but the 25 listed here are some of the best examples of the commonwealth's significant natural and historic resources. Mew Map>



A Tour of Old Growth Forests

located primarily in north-central Pennsylvania, the 20 sites on the auto tour of old growth. forests represent many different ecosystems, not only deep classic "big tree" forests. Mew Mag>



Explore the Pennsylvania Wilds Region

Visit these key destinations and DONR sites that highlight the outstanding natural assets and recreational resources the region has to offer. <u>Mew Map≻</u>



Explore Pennsylvania DCNR's LEED Certified Buildings

LEED, or Leadership in Energy & Environmental Design, is a green building certification program that recognizes best-in-class building strategies and practices. To receive LEED certification, building projects satisfy prerequisites and earn points to achieve different levels of certification. Currently, the Pennsylvania Department of Conservation and Natural Resources has 13 LEED certified buildings, 4 more are currently going through the certification process while 4 are in the planning stage. Mew Map>

www.dom.pe.gov

esn

Seminole Tribe of Florida Attractions

Tourism Points of Interest

0

1.0.2

and the second second

in the growth states

h - 20104

Story Maps

🖉 Film der anteret - Hand 🗴 🗙	C 123 1994	s 🔨 🔤 ville volek- dre	NOME X TO SHARE	Managaran A.	📸 Special Accession in	· · · · · · · · · · · · · · · · · · ·	A HERE
← - C O \v. searc	soundhaw is when	NISZ/					
🔠 Арро 🛞 🚭 сылыкы жал	anan 🖬 Geganie k	en 🖺 Utidishaarta	- Repúblik for Place Con	🔝 Urgels Ba	🕺 Markey, CLEUR	all beams stress	📮 Antonione Ce
and the second					and the second second second	A REAL PROPERTY AND INCOME.	

Home Governorige Box ady know Schedule Educider Empress Contracted Readings Contact

An and Manage Despiration Result.

MAKING PROGRESS FOR HAWAI'I



Governor Ige's 2017 Accomplishments

House has the PAST AND CHARTEN & HANT CONDUCTOR Oblight has the Color Conductor Color has the Color Conductor Color has the Color Conductor Color has the Color Conductor South and the Color Conductor South and the Color Conductor Color has the Color Color Color Co

and solve solver of the old at-UCT operations a uncertainty of the for some patients to interferent all averaging works are the solver conject the inger gravities of access control and work made at the solver solver to all works works and at the patients of a very solver





Resilient City Recovery Maps

Interactive Maps Overview to Aid in the City's Recovery from the October 2017 Wildfires.



Seminole Tribe of Florida

The Servinde Tribe of Florkis ourrently employs more than 2,000 non-indians and purchases more than 324 million dollars in goods and services from more than 850 Fordia workins a year. In addition, the Tribe pays 33.5 million in fodoral payroll saves. The Servinde Tribe of Florida has more non-compassion resensations than any mbe in North America. Take a walk through our six reservations by circling the points on the map or the mages below.



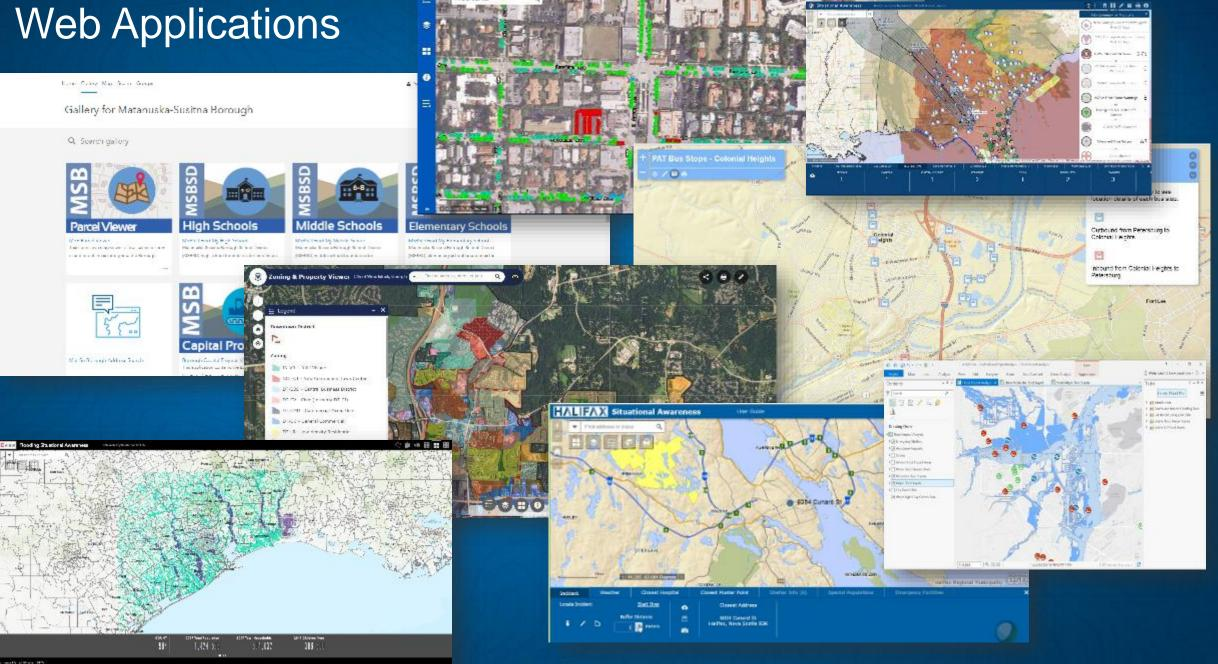
Growing a Resilient Anchorage from the Ground Up

Cities of Service and Mayor Berkowitz partner to increase food security in our community

The STOP Homepage 🖬 🖬 🖉

Hank cally of April page 4

Web Applications



Public Parking Incomation - Les Alcohort an ind on edcreas

ArcGIS Hub Is Transforming Community Engagement and Collaboration

Organizing and Leveraging Stakeholder Interactions



Enabling Civic Participation

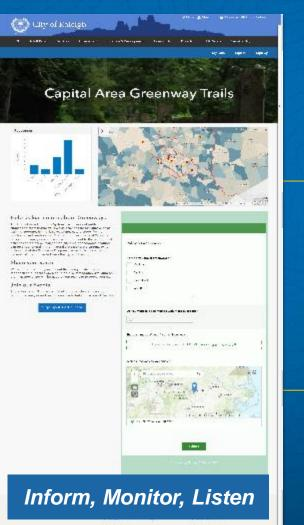
Initiatives

Building Bridges from Vision to Execution

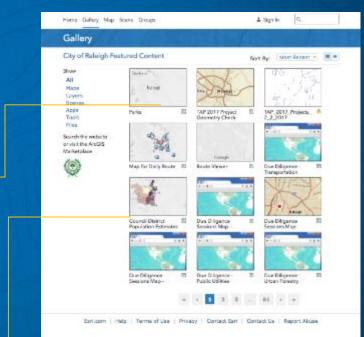
Government Site

Felablic	Parks, Recession and	Out and Brona are	Dops at Pages
Annexo Asi Nati Ani Sala Ani Sala Ani Sala Ani Sala Ani Sala Ani Sala Ani Sala Ani Ani Sala Ani Sala A	A A obtained to the second sec	Q E E E E E E E E E E E E E E E E E E E	Alexandro Alexan
Li dan i Ane Ani Ane Ani Ane Ani Ani Ani Ani Ani Ani Ani Ani Ani Ani	And	YARD SALE	
Contraction of the second seco	WE State of Second Seco	Experts A - Constant Set Solars Son to a Constant Set Solars Son to a constant Set Solars Son to Constant Set Solars Son to Solars Solars Solars Solars Solars Solars Solars Solars Solars	
	berte Gane of Hea Nation S	Contraction Contra	
۲	6000	Physical Articles 2577 Press Articles Venes (C200)	Mala péritan Kabupatén Kabupatén

Initiatives



GIS Content & Apps



Every Community wants to be...



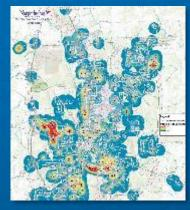
Nacogdoches, TX

 Smart devices coupled with mobile GIS solutions enable City GIS to get data into the field quickly.

Eliminated paper-based work orders.

 Transitioning from paper to digital workflows saved 11 hours/day (\$230/day) or 2,860 hours/year (\$60,000/year).







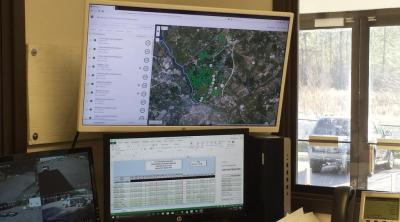


North Augusta, SC

 Modernized work order management process from paper to web-based common view in field and office.

 Faster customer service: City reduced average response time from 33 hours to 8 hours.

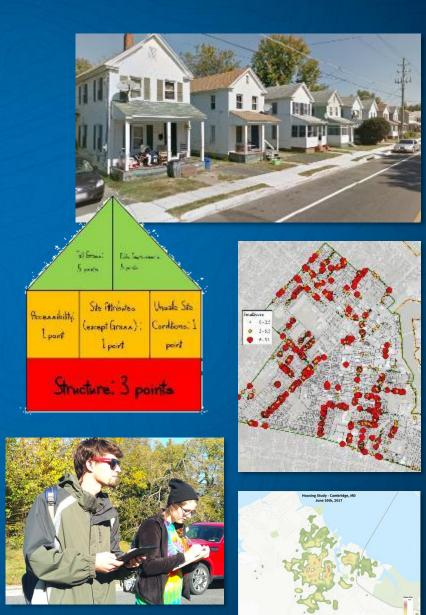
 Savings on fuel and mileage through reduced number of daily trips.





Cambridge, MD

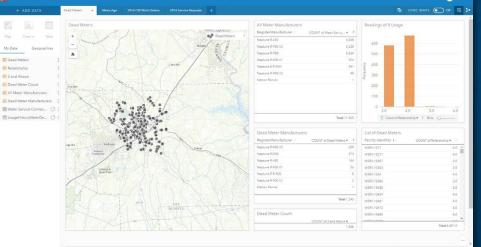
- City of 12,480 wanted to map property conditions of all residential structures to identify deteriorating housing stock and at risk properties.
- Piloted a GIS workflow in one ward of city
- Effort resulted in securing \$1 Million (to date) from U.S., State of Maryland and Habitat for Humanity for housing improvements – in just one ward.
- Initiative is now expanding to remainder of City and other Eastern Shore communities.



Opelika, AL

- Opelika Utilities serves 14,000 water customers.
- City took a closer look at potential revenue loss and solutions to help increase revenue more efficiently.
- Non-operational (dead) meters are City's primary concern for non-revenue water.
- Discovered problem was bigger than they ever imagined
 (3,000 of 14,000 meters or more than 20%) were dead.
- Losses were \$25,000/month or \$300,000/year
- Using spatial analysis, determined dead meters were result of one manufacturer and model – still under warranty. No cost to City. d





New Bern, NC

 For each person not counted during the Census, it costs a community \$1,624/person per year. GIS is essential for Census preparation.

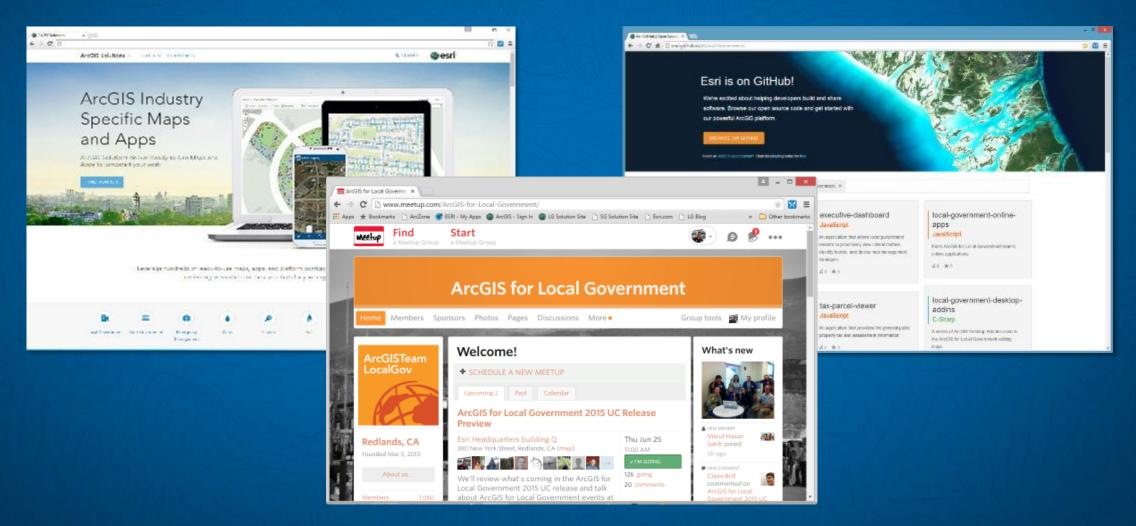
 Estimated savings of \$50,000 following each of the last 2 Census counts by doing redistricting in house vs. hiring an outside consultant.

 City provides utility services to customers outside the city limits. Non-city customers pay a 2x rate but nearly 2,000 customers were not being assessed the accurate rate – recovered \$250,000 annually.



The Community

It's not just about the technology



Thank you

Chris Nickola <u>cnickola@esri.com</u>